Building a National Environmental Public Health Tracking Program

Judith R. Qualters, Ph.D.
Chief, Environmental Health Tracking Branch
Division of Environmental Hazards and Health Effects
National Center for Environmental Health
Centers for Disease Control and Prevention (CDC)
404-498-1815

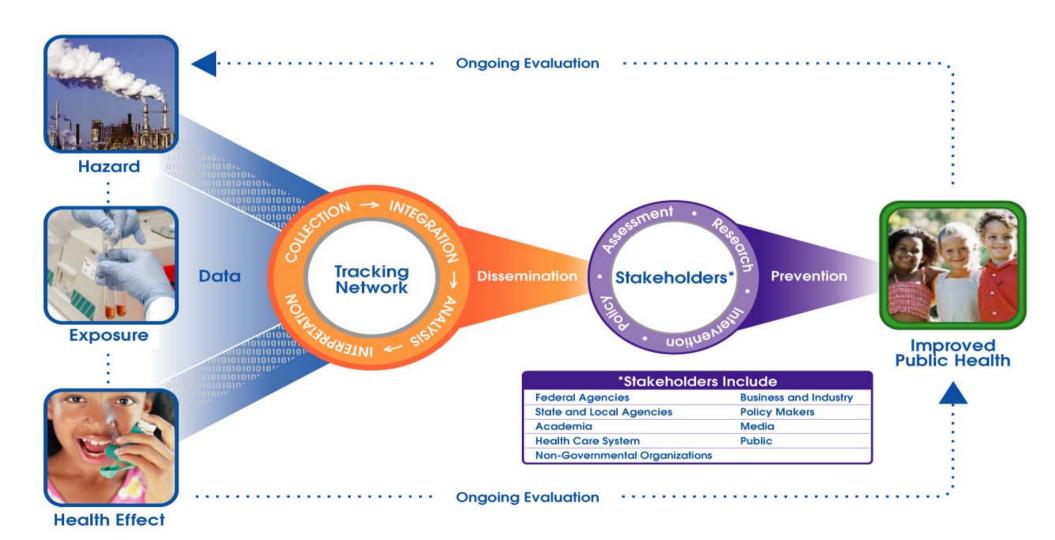


Outline

- Overview
- Defining the National Environmental Public Health Tracking Network
- Moving Forward



ENVIRONMENTAL PUBLIC HEALTH TRACKING



The National Environmental Public Health Tracking Program Mission & Goals

To provide information from a nation-wide network of integrated environmental monitoring and public health data systems so that all sectors can take action to prevent and control environmentally related health effects.



Goal #1:
Build a
Sustainable,
National
Environmental
Public Health
Tracking
Network.



Goal #2: Increase Environmental Public Health Tracking Capacity



Goal #3: Disseminate Credible Information



Goal #4:
Advance
Environmental
Public Health
Science for
Practice and
Research



Goal #5:
Bridge the
Gap
Between
Public
Health and
the
Environment





Program Components

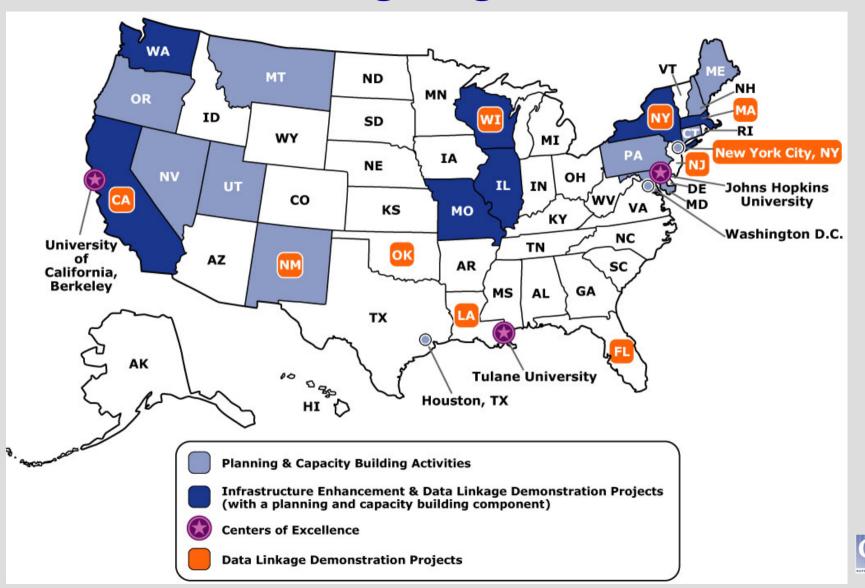



Partners -2004

- State and local health departments
- Academic Centers of Excellence
- National public health and environmental health professional organizations
- Advocacy groups
- Environmental Protection Agency
- National Aeronautics and Space Administration



The National Environmental Public Health Tracking Program - 2004





"Hello, Emily. This is Gladys Murphy up the street. Fine, thanks . . . Say, could you go to your window and describe what's in my front yard?"


Information Technology

What is the EPHT Network?



Characteristics of an Ideal EPHT Network (adapted from Hertz-Picciotto, AJPH, 1996)

- High-quality, timely mortality and morbidity data with high resolution geographic coordinates
- A wide range of information on exposures based on biomonitoring, personal monitors, or exposure modeling
- Relevant, high-quality, timely emissions data and monitoring data for air, water, soil, and food – all based on temporally and spatially appropriate sampling schedules





Characteristics of an Ideal EPHT Network (adapted from Hertz-Picciotto, AJPH, 1996)

- Updated population data for denominators to calculate rates with adjustment for migration and socio-demographic factors
- Ability to link geographically and in some situations, individually
- Fine enough resolution to enable evaluation of effects from localized environmental exposures in small areas.



At-A-Glance

Features of the National Environmental Public Health Tracking Network

- Web-enabled
- Standards-based (PHIN)
- Compatible with EPA Exchange Network
- Exists at the local, state, & national level
- Provides direct access to distributed data sources (and exchange of information as appropriate)
- Comprised of a core set of health effects, exposures and hazards that all states/locals will track



At-A-Glance Features of the National Environmental Public Health Tracking Network (cont'd)

- Flexible design so states/locals can also track their own unique priorities
- Includes central catalog of EPHT data and data owners
- Serves multiple customers but levels of access are based on the roles and purpose of the customer
- Includes tools for linkage, visualization, analysis, generation of alerts, and reporting
- HIPAA compliant





Part of CDC's Public Health Information Network

Early Event Detection
BioSense

Outbreak Management Outbreak Management System

> Surveillance NEDSS EPHT

Secure Communications Epi-X

Analysis & Interpretation
BioIntelligence
analytic technology

Information Dissemination & KM CDC Website Health alerting

PH Response
Countermeasure administration
Lab, vaccine,
prophylaxis_




Federal Health
Architecture, NHII &
Consolidated
Health Informatics



Moving Forward

Strategies and Accomplishments



Standards and Network Development Workgroup

- Works with CDC and its contractors to
 - define requirements, identify standards, define terms, and ensure compatibility with PHIN and EPA's NEIEN
- Comprised of 4 subgroups:
 - Metadata and Data Quality
 - Data Sharing/Access
 - Geography and Locational Referencing
 - Network Architecture Subgroup



New York Pilot Data Exchange Project

Purpose:

- To implement and test a system for exchange of air monitoring data between the New York State Environmental and Health Departments
- To examine interoperability issues between CDC's PHINMS and EPA's NEIEN
- To provide lessons learned to CDC and other partners
- Content experts working closely with information technology experts
- Expected completion: Sept, 2004



Data Linkages Workgroup

Functions:

- Compile and share lessons learned in linking health, environmental hazard, and exposure data
- Develop recommendations

5 subgroups:

- Asthma, Birth Defects, Cancer, Lead poisoning/exposure, Pesticide poisoning/exposure
- Working report completed and provided to EPHT funded partners
- Recommendations focus on continued gathering of lessons learned, need for standards and guidance documents, research needs, and partnership



Legislation & Partner Agreements Workgroup

- Bill Writer's Tool Kit
 - In collaboration with the Program Marketing Workgroup
- Legislation & Regulations Guidance
- Memorandum of Understanding (MOU) Guidance



Program Marketing Workgroup

- Assist CDC in planning national communication strategy
- Developing key program messages and concepts
- Identifying audiences, outreach strategies
- Subgroups:
 - Community Outreach
 - Messages Mapping
 - Existing Materials Search/Review



Other Communications, Education, and Outreach Activities

- Communications contract with ORISE
- State planning consortiums
- Outreach to state and local agencies and health care providers through national organizations
 - Cooperative agreements with ASTHO and NACCHO
 - NEHA, ECOS, PSR subcontracts

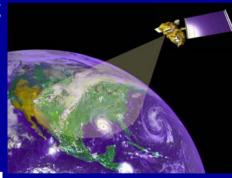


Pilot Project for Evaluating Air Quality Characterization Methods

- Collaborative Effort
 - CDC EPHT Program
 - Three EPHT State Partners
 - EPA Office of Research& Development
 - EPA Office of Air QualityPlanning & Standards
- Purpose: to evaluate alternative methods for generating air quality characterization information that can be ROUTINELY used for EPHT.



Ambient Air Monitoring



NASA Satellite Data



Air Quality Models



Health and Environment Linked for Information Exchange, Atlanta (HELIX)

- Initiated by CDC in 2003
- Goals:



- Develop a local network of integrated environmental monitoring and public health data systems
- Develop tools for accessing, linking, analyzing, and disseminating data that will inform the National
- 5-county Metropolitan Atlanta Area
- Collaborative effort with EPA and NASA
- Includes 70 participants representing federal, state, local, and academic environmental and health partners

Where Do We Go From Here?

All activities focus on moving into implementation phase in late 2005

For more information: www.cdc.gov/nceh/tracking

